

PROJECT NO.: 19011:

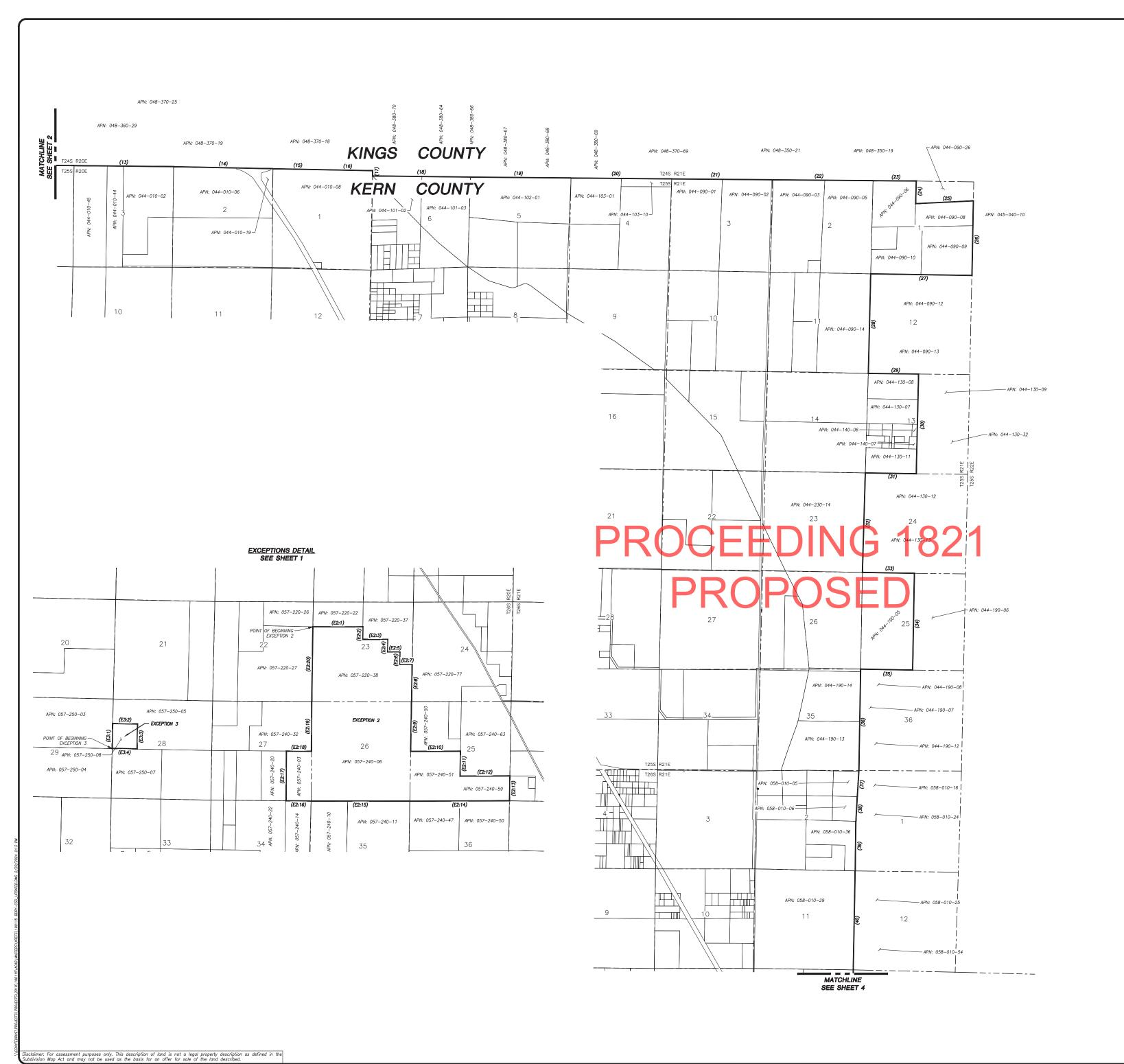
DRAWN BY: AA

QA/QC BY: PH

SCALE: AS SHOWN

SHEET NO.:





	COURSE 1	ABLE
LINE #	BEARING	DISTANCE
(14)	S88*48'12"E	5280.70
(15)	S88*52'34"E	2646.48
(16)	S88*51'44"E	2648.10
(17)	S00°45'40"W	276.54
(18)	S89*18'15"E	5204.35
(19)	S89*05'35"E	5099.23
(20)	S89*17'46"E	5274.96
(21)	S89*17'46"E	5274.96
(22)	S89*17'46"E	5739.11
(23)	S89*17'27"E	2441.26
(24)	S01*27'09"W	997.47
(25)	S88*51'36"E	3048.05
(26)	S01*15'31"W	4002.22
(27)	N88°28'31"W	5378.84
(28)	S01°35'14"W	5290.29
(29)	S88*49'30"E	2703.84
(30)	S01°36'03"W	5288.65
(31)	N88*46'42"W	2732.89
(32)	S01*52'59"W	5285.00
(33)	S88*43'17"E	2762.98
(34)	S01*14'23"W	5286.42
(35)	N88*38'23"W	2760.02
(36)	S01*12'26"W	5287.49
(37)	S06*04'43"W	1306.96
(38)	S01*19'48"W	1318.72
(39)	S00*56'49"W	2633.76
(40)	S01*06'12"W	5255.26
(41)	S01°08'51"W	5271.40
	EXCEPTION	
(E2:1)	S89*51'27"E	2657.62
(E2:1) (E2:2)	S89*51'27"E S00*58'02"W	2657.62 661.07
(E2:1) (E2:2) (E2:3)	S89*51'27"E S00*58'02"W S89*51'14"E	2657.62 661.07 1327.53
(E2:1) (E2:2) (E2:3) (E2:4)	S89*51'27"E S00*58'02"W S89*51'14"E S01*02'20"W	2657.62 661.07 1327.53 661.01
(E2:1) (E2:2) (E2:3) (E2:4) (E2:5)	S89*51'27"E S00*58'02"W S89*51'14"E S01*02'20"W S89*51'26"E	2657.62 661.07 1327.53 661.01 663.35
(E2:1) (E2:2) (E2:3) (E2:4) (E2:5) (E2:6)	S89*51'27"E S00*58'02"W S89*51'14"E S01*02'20"W S89*51'26"E S01*01'01"W	2657.62 661.07 1327.53 661.01 663.35 660.18
(E2:1) (E2:2) (E2:3) (E2:4) (E2:5) (E2:6) (E2:7)	\$89'51'27"E \$00'58'02"W \$89'51'14"E \$01'02'20"W \$89'51'26"E \$01'01'01"W \$89'52'05"E	2657.62 661.07 1327.53 661.01 663.35 660.18 663.16
(E2:1) (E2:2) (E2:3) (E2:4) (E2:5) (E2:6) (E2:7) (E2:8)	\$89'51'27"E \$00'58'02"W \$89'51'14"E \$01'02'20"W \$89'51'26"E \$01'01'01"W \$89'52'05"E \$01'02'01"W	2657.62 661.07 1327.53 661.01 663.35 660.18 663.16
(E2:1) (E2:2) (E2:3) (E2:4) (E2:5) (E2:6) (E2:7) (E2:8) (E2:9)	\$89'51'27"E \$00'58'02"W \$89'51'14"E \$01'02'20"W \$89'51'26"E \$01'01'01"W \$89'52'05"E \$01'02'01"W \$01'01'13"W	2657.622 661.07 1327.53 661.01 663.35 660.18 663.16 1980.18 2643.36
(E2:1) (E2:2) (E2:3) (E2:4) (E2:5) (E2:6) (E2:7) (E2:8) (E2:9) (E2:10)	\$89'51'27"E \$00'58'02"W \$89'51'14"E \$01'02'20"W \$89'51'26"E \$01'01'01"W \$89'52'05"E \$01'02'01"W \$01'01'13"W \$89'46'49"E	2657.622 661.07 1327.53 661.01 663.35 660.18 663.16 1980.18 2643.36
(E2:1) (E2:2) (E2:3) (E2:4) (E2:5) (E2:6) (E2:7) (E2:8) (E2:9) (E2:10) (E2:11)	\$89'51'27"E \$00'58'02"W \$89'51'14"E \$01'02'20"W \$89'51'26"E \$01'01'01"W \$89'52'05"E \$01'02'01"W \$01'01'13"W \$089'46'49"E \$01'00'30"W	2657.622 661.07 1327.53 661.01 663.35 660.18 663.16 1980.18 2643.36 2649.02
(E2:1) (E2:2) (E2:3) (E2:4) (E2:5) (E2:6) (E2:7) (E2:8) (E2:9) (E2:10) (E2:11)	\$89'51'27"E \$00'58'02"W \$89'51'14"E \$01'02'20"W \$89'51'26"E \$01'01'01"W \$89'52'05"E \$01'02'01"W \$01'01'13"W \$89'46'49"E \$01'00'30"W \$89'47'05"E	2657.62 661.07 1327.53 661.01 663.35 660.18 663.16 1980.18 2643.36 2649.02
(E2:1) (E2:2) (E2:3) (E2:4) (E2:5) (E2:6) (E2:7) (E2:8) (E2:10) (E2:11) (E2:12) (E2:13)	S89'51'27"E S00'58'02"W S89'51'14"E S01'02'20"W S89'51'26"E S01'01'01"W S89'52'05"E S01'02'01"W N89'46'49"E S01'00'30"W N89'47'05"E S00'59'46"W	2657.62 661.07 1327.53 661.01 663.35 660.18 663.16 1980.18 2643.36 2649.02 1321.87 2649.30
(E2:1) (E2:2) (E2:3) (E2:4) (E2:5) (E2:6) (E2:7) (E2:8) (E2:10) (E2:11) (E2:12) (E2:13) (E2:14)	\$89'51'27"E \$00'58'02"W \$89'51'14"E \$01'02'20"W \$89'51'26"E \$01'01'01"W \$89'52'05"E \$01'02'01"W \$01'01'13"W \$89'46'49"E \$01'00'30"W \$89'47'05"E \$00'59'46"W \$89'47'20"W	2657.62 661.07 1327.53 661.01 663.35 660.18 663.16 1980.18 2643.36 2649.02 1321.87 2649.3 1322.06
(E2:1) (E2:2) (E2:3) (E2:4) (E2:5) (E2:6) (E2:7) (E2:8) (E2:10) (E2:11) (E2:11) (E2:12) (E2:13) (E2:14) (E2:15)	S89'51'27"E S00'58'02"W S89'51'14"E S01'02'20"W S89'51'26"E S01'01'01"W S89'52'05"E S01'02'01"W S01'01'13"W N89'46'49"E S01'00'30"W N89'47'05"E S00'59'46"W S89'47'20"W N89'55'10"W	2657.62 661.07 1327.53 661.01 663.35 660.18 663.16 1980.18 2643.36 2649.02 1321.87 2649.30 1322.06 5299.14
(E2:1) (E2:2) (E2:3) (E2:4) (E2:5) (E2:6) (E2:7) (E2:8) (E2:10) (E2:11) (E2:11) (E2:12) (E2:13) (E2:14) (E2:15) (E2:16)	S89'51'27"E S00'58'02"W S89'51'14"E S01'02'20"W S89'51'26"E S01'01'01"W S89'52'05"E S01'02'01"W S01'01'13"W N89'46'49"E S01'00'30"W N89'47'05"E S00'59'46"W S89'47'20"W N89'55'10"W N89'28'31"W	2657.62 661.07 1327.53 661.01 663.35 660.18 663.16 1980.18 2643.36 2649.02 1321.87 2649.30 1322.06 5299.14 5243.85
(E2:1) (E2:2) (E2:3) (E2:4) (E2:5) (E2:6) (E2:7) (E2:8) (E2:10) (E2:11) (E2:12) (E2:13) (E2:14) (E2:15) (E2:16) (E2:17)	S89'51'27"E S00'58'02"W S89'51'14"E S01'02'20"W S89'51'26"E S01'01'01"W S89'52'05"E S01'02'01"W S01'01'13"W N89'46'49"E S01'00'30"W N89'47'05"E S00'59'46"W S89'47'20"W N89'28'31"W N00'27'40"E	2657.62 661.07 1327.53 661.01 663.35 660.18 663.16 1980.18 2643.36 2649.02 1321.87 2649.30 1322.06 5299.14 5243.85 1330.47 2638.96
(E2:1) (E2:2) (E2:3) (E2:4) (E2:5) (E2:6) (E2:7) (E2:8) (E2:9) (E2:10) (E2:11) (E2:12) (E2:13) (E2:14) (E2:15) (E2:16) (E2:17) (E2:18)	\$89'51'27"E \$00'58'02"W \$89'51'14"E \$01'02'20"W \$89'51'26"E \$01'01'01"W \$89'52'05"E \$01'02'01"W \$01'01'13"W \$89'46'49"E \$01'00'30"W \$89'47'05"E \$00'59'46"W \$89'47'20"W \$89'47'20"W \$89'28'31"W \$80'27'40"E \$89'41'16"E	2657.62 661.07 1327.53 661.01 663.35 660.18 663.16 1980.18 2643.36 2649.02 1321.87 2649.30 1322.06 5299.14 5243.85 1330.47 2638.96
(E2:1) (E2:2) (E2:3) (E2:4) (E2:5) (E2:6) (E2:7) (E2:8) (E2:10) (E2:11) (E2:12) (E2:13) (E2:14) (E2:15) (E2:16) (E2:18) (E2:18)	\$89'51'27"E \$00'58'02"W \$89'51'14"E \$01'02'20"W \$89'51'26"E \$01'01'01"W \$89'52'05"E \$01'02'01"W \$01'01'13"W \$89'46'49"E \$01'00'30"W \$89'47'05"E \$00'59'46"W \$89'47'20"W \$89'47'20"W \$89'47'20"W \$89'47'20"W \$89'47'40"E \$89'41'16"E \$00'24'13"E	2657.62 661.07 1327.53 661.01 663.35 660.18 2643.36 2649.02 1321.87 2649.3 1322.06 5299.14 5243.85 1330.47 2638.96 1327.82
(E2:1) (E2:2) (E2:3) (E2:4) (E2:5) (E2:6) (E2:7) (E2:8) (E2:10) (E2:11) (E2:12) (E2:13) (E2:14) (E2:15) (E2:16) (E2:17) (E2:18) (E2:19) (E2:19)	S89'51'27"E S00'58'02"W S89'51'14"E S01'02'20"W S89'51'26"E S01'01'01"W S89'52'05"E S01'02'01"W S01'01'13"W N89'46'49"E S01'00'30"W N89'47'05"E S00'59'46"W S89'47'20"W N89'28'31"W N00'27'40"E S89'41'16"E N00'24'13"E N00'51'43"E	2657.62 661.07 1327.53 661.01 663.35 660.18 2643.36 2649.02 1321.87 2649.30 1322.06 5299.14 5243.85 1330.47 2638.96
(E2:1) (E2:2) (E2:3) (E2:4) (E2:5) (E2:6) (E2:7) (E2:8) (E2:10) (E2:11) (E2:12) (E2:13) (E2:14) (E2:15) (E2:16) (E2:17) (E2:18) (E2:19)	\$89'51'27"E \$00'58'02"W \$89'51'14"E \$01'02'20"W \$89'51'26"E \$01'01'01"W \$89'52'05"E \$01'02'01"W \$01'01'13"W \$89'46'49"E \$01'00'30"W \$89'47'05"E \$00'59'46"W \$89'47'20"W \$89'47'20"W \$89'28'31"W \$00'27'40"E \$89'41'16"E \$00'51'43"E \$\$00'51'43"E	2657.62 661.07 1327.53 661.01 663.35 660.18 663.16 1980.18 2643.36 2649.02 1321.87 2649.30 1322.06 5299.14 5243.85 1330.47 2638.96 1327.82 2643.85 3966.25
(E2:1) (E2:2) (E2:3) (E2:4) (E2:5) (E2:6) (E2:7) (E2:8) (E2:10) (E2:11) (E2:12) (E2:13) (E2:14) (E2:15) (E2:16) (E2:17) (E2:18) (E2:19) (E2:19)	\$89'51'27"E \$00'58'02"W \$89'51'14"E \$01'02'20"W \$89'51'26"E \$01'01'01"W \$89'52'05"E \$01'02'01"W \$01'01'13"W \$89'46'49"E \$01'00'30"W \$89'47'05"E \$00'59'46"W \$89'47'20"W \$89'28'31"W \$00'27'40"E \$89'41'16"E \$00'24'13"E \$00'51'43"E \$\$CEPTION \$\$01'12'00"E	2657.62 661.07 1327.53 661.01 663.35 660.18 663.16 1980.18 2643.36 2649.02 1321.87 2649.30 1322.06 5299.14 5243.85 1330.47 2643.89 1327.82 2643.89 3966.29
(E2:1) (E2:2) (E2:3) (E2:4) (E2:5) (E2:6) (E2:7) (E2:8) (E2:9) (E2:10) (E2:11) (E2:12) (E2:13) (E2:14) (E2:15) (E2:16) (E2:17) (E2:18) (E2:19) (E2:20)	\$89'51'27"E \$00'58'02"W \$89'51'14"E \$01'02'20"W \$89'51'26"E \$01'01'01"W \$89'52'05"E \$01'02'01"W \$01'01'13"W \$89'46'49"E \$01'00'30"W \$89'47'05"E \$00'59'46"W \$89'47'20"W \$89'47'20"W \$89'47'20"W \$89'47'20"W \$89'41'16"E \$00'24'13"E \$00'51'43"E \$\$CEPTION \$81'12'00"E \$88'51'27"E	2657.62 661.07 1327.53 661.01 663.35 660.18 663.16 1980.18 2643.36 2649.02 1321.87 2649.30 1322.06 5299.14 5243.85 1330.47 2638.96 1327.82 2643.89 3966.29
(E2:1) (E2:2) (E2:3) (E2:4) (E2:5) (E2:6) (E2:7) (E2:8) (E2:10) (E2:11) (E2:12) (E2:13) (E2:14) (E2:15) (E2:16) (E2:17) (E2:18) (E2:19) (E2:19)	\$89'51'27"E \$00'58'02"W \$89'51'14"E \$01'02'20"W \$89'51'26"E \$01'01'01"W \$89'52'05"E \$01'02'01"W \$01'01'13"W \$89'46'49"E \$01'00'30"W \$89'47'05"E \$00'59'46"W \$89'47'20"W \$89'28'31"W \$00'27'40"E \$89'41'16"E \$00'24'13"E \$00'51'43"E \$\$CEPTION \$\$01'12'00"E	2657.62 661.07 1327.53 661.01 663.35 660.18 2643.36 2649.02 1321.87 2649.30 1322.06 5299.14 5243.85 1330.47 2638.96 1327.82

NOTE

SEE INDIVIDUAL SHEETS FOR FOLLOWING INFORMATION: COURSE NUMBERS, LINE TABLES, CURVE TABLES, RADIAL TABLES AND ASSESSOR PARCEL NUMBERS.

ALL BEARINGS & DISTANCES COMPILED FROM RECORD.

LEGEND

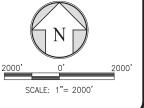
PROPOSED LOST HILLS CONSOLIDATED SERVICE
DISTRICT FORMATION (229,334+/- ACRES)

— — - — SECTION

TOWNSHIP/RANG







PROJECT NO.: 190115

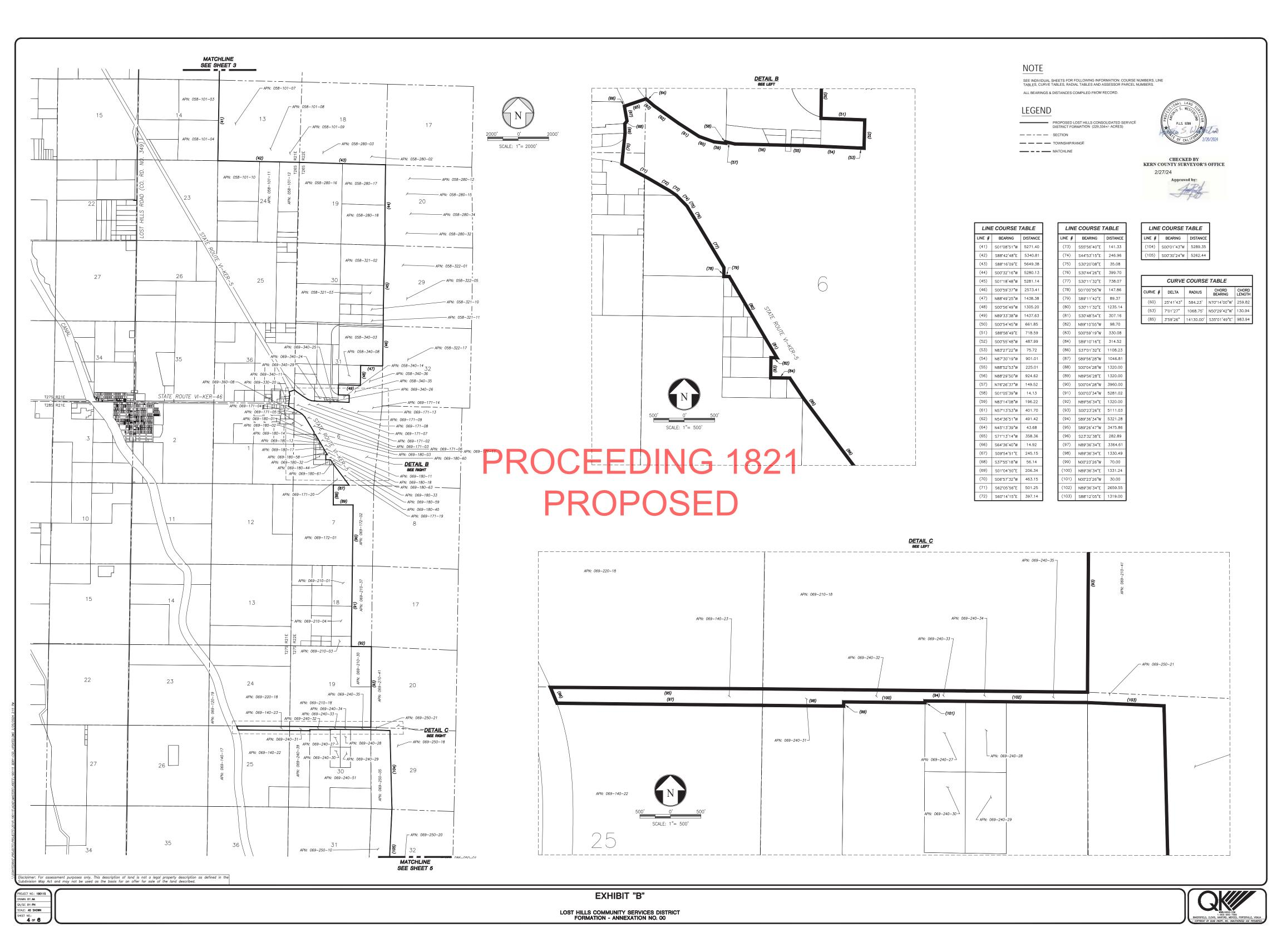
DRAWN BY: AA

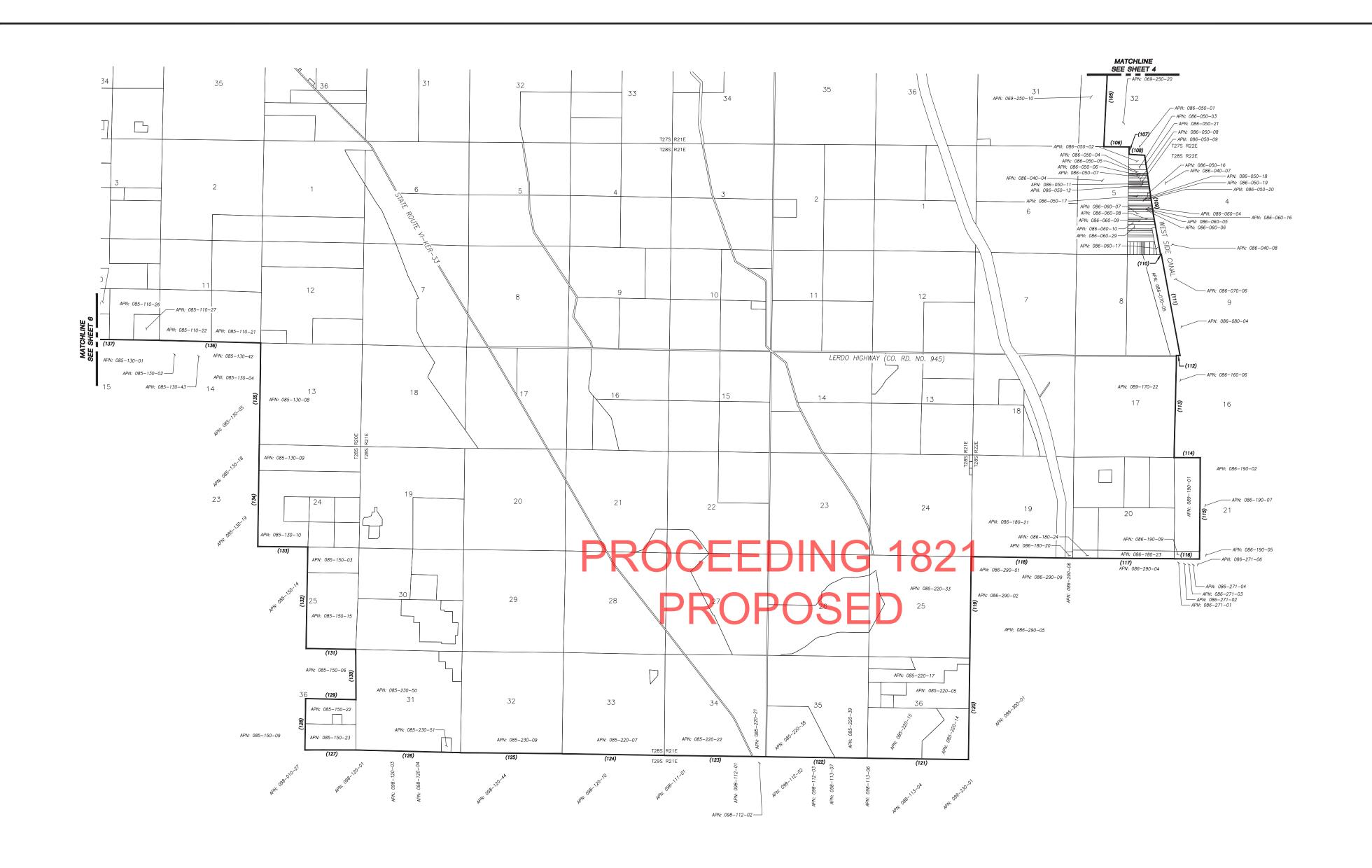
QA/QC BY: PH

SCALE: AS SHOWN

EXHIBIT "B"







LINE COURSE TABLE		
LINE #	BEARING	DISTANCE
(105)	S00°30'24"W	5262.44
(106)	S88*38'55"E	1239.50
(107)	S01°10'35"E	319.24
(108)	S87°59'16"E	817.98
(109)	S09°49'31"E	5242.57
(110)	N89*27'32"E	77.12
(111)	S11°36'23"E	5386.00
(112)	S89*23'32"W	264.77
(113)	S00°29'15"W	5279.33
(114)	S89*58'08"E	1353.31
(115)	S00*20'11"W	5291.92
(116)	N89*32'13"W	1353.11
(117)	N89*52'38"W	5279.22
(118)	N89*19'06"W	5287.85
(119)	S00°32'48"W	5284.49
(120)	S00°32'12"W	5279.04
(121)	N89*26'56"W	5269.23
(122)	N89*26'11"W	5268.72
(123)	N89*49'41"W	5304.55
(124)	N89*18'26"W	5325.99
(125)	N89*38'56"W	5291.22
(126)	N89*38'56"W	5439.10
(127)	N89*05'34"W	2659.47
(128)	N00*47'24"E	2646.42
(129)	S88*56'00"E	2654.28
(130)	N00*29'54"E	2639.12
(131)	N88*55'05"W	2668.41
(132)	N01*23'19"E	5280.00
(133)	N88*55'11"W	2640.00
(134)	N01*23'19"E	5280.00
(135)	N01*23'19"E	5298.06
(136)	N88*35'26"W	5267.46
(137)	N88*35'26"W	5276.04

NOTE

SEE INDIVIDUAL SHEETS FOR FOLLOWING INFORMATION: COURSE NUMBERS, LINE TABLES, CURVE TABLES, RADIAL TABLES AND ASSESSOR PARCEL NUMBERS.

ALL BEARINGS & DISTANCES COMPILED FROM RECORD.

LEGEND

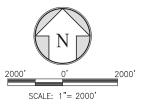
PROPOSED LOST HILLS CONSOLIDATED SERVICE DISTRICT FORMATION (229,334+/ ACRES)

— — — SECTION
— — — TOWNSHIP/RANGE

— — — TOWNSHIP/RAF

CHECKED BY
KERN COUNTY SURVEYOR'S OFFICE
2024-02-27
Approved by:



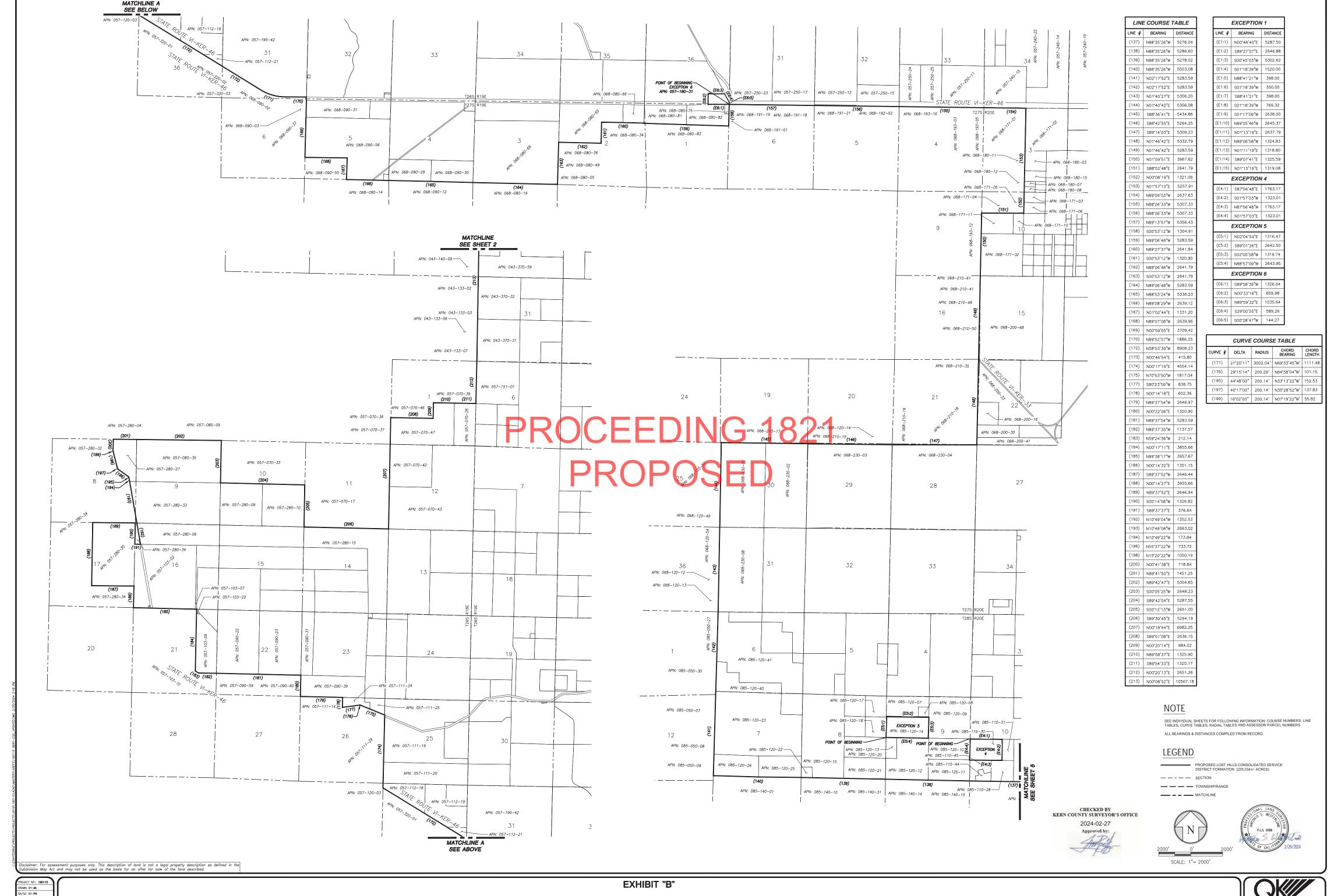


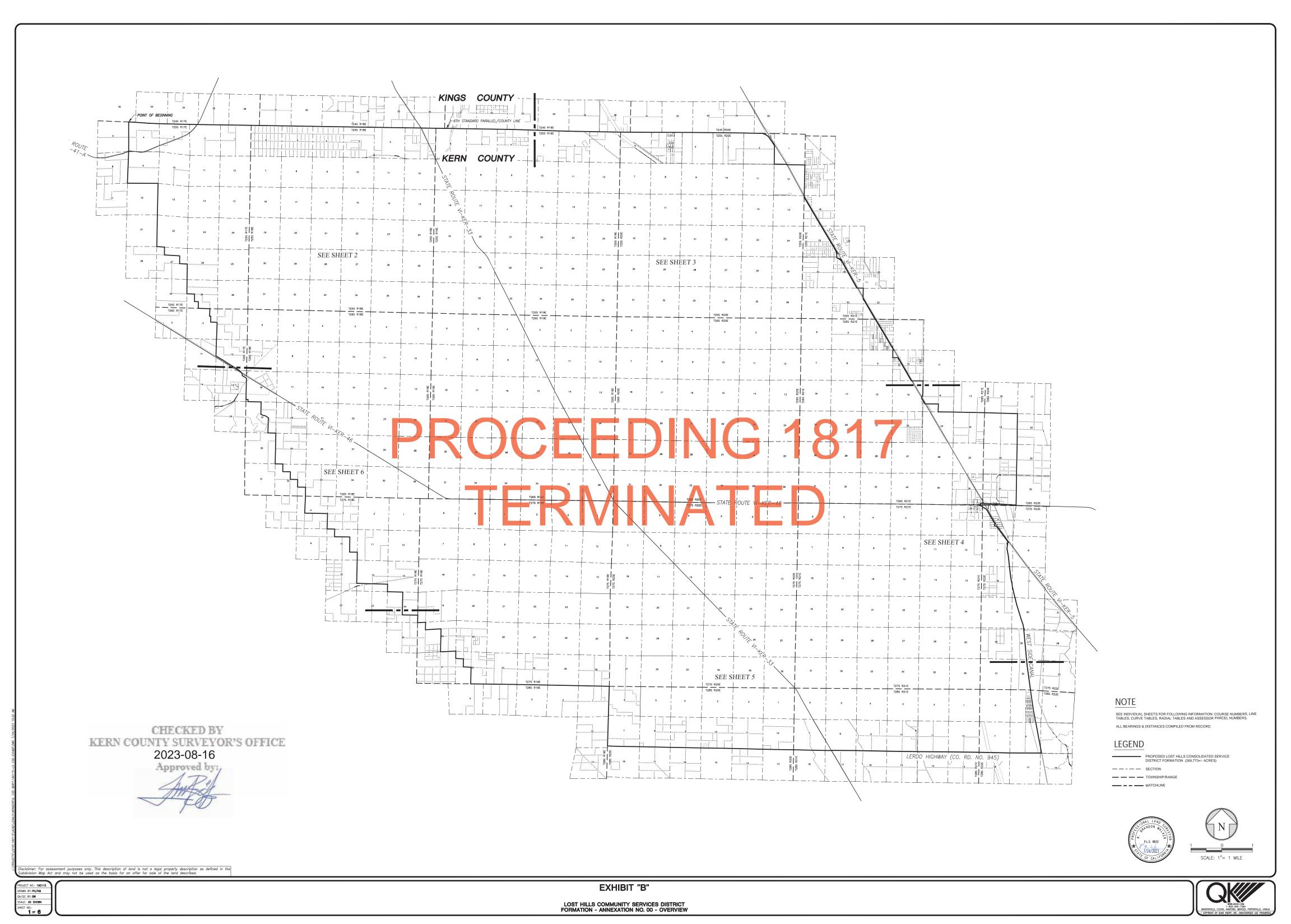
Disclaimer: For assessment purposes only. This description of land is not a legal property description as defined in the Subdivision Map Act and may not be used as the basis for an offer for sale of the land described.

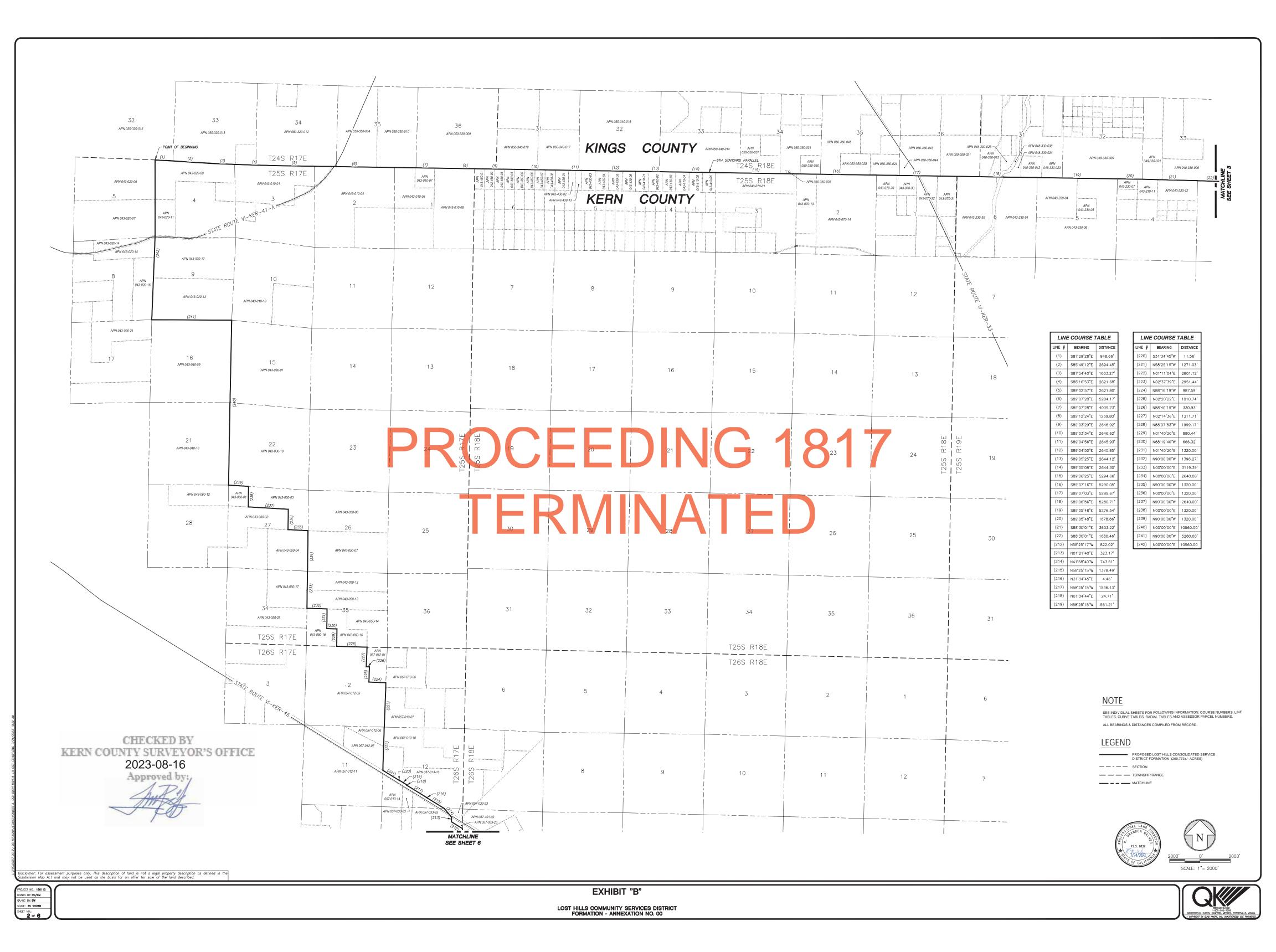
EXHIBIT "B"

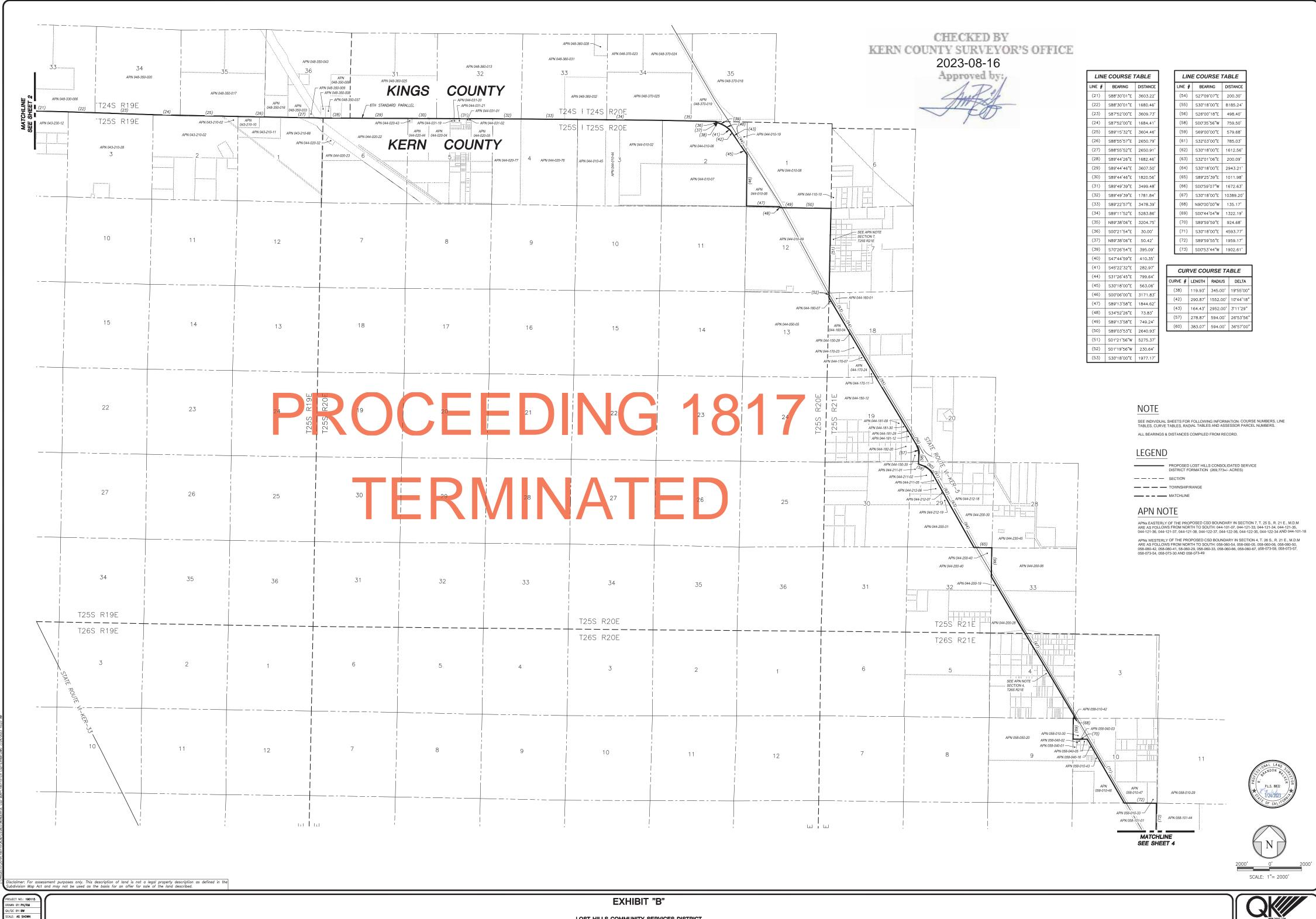


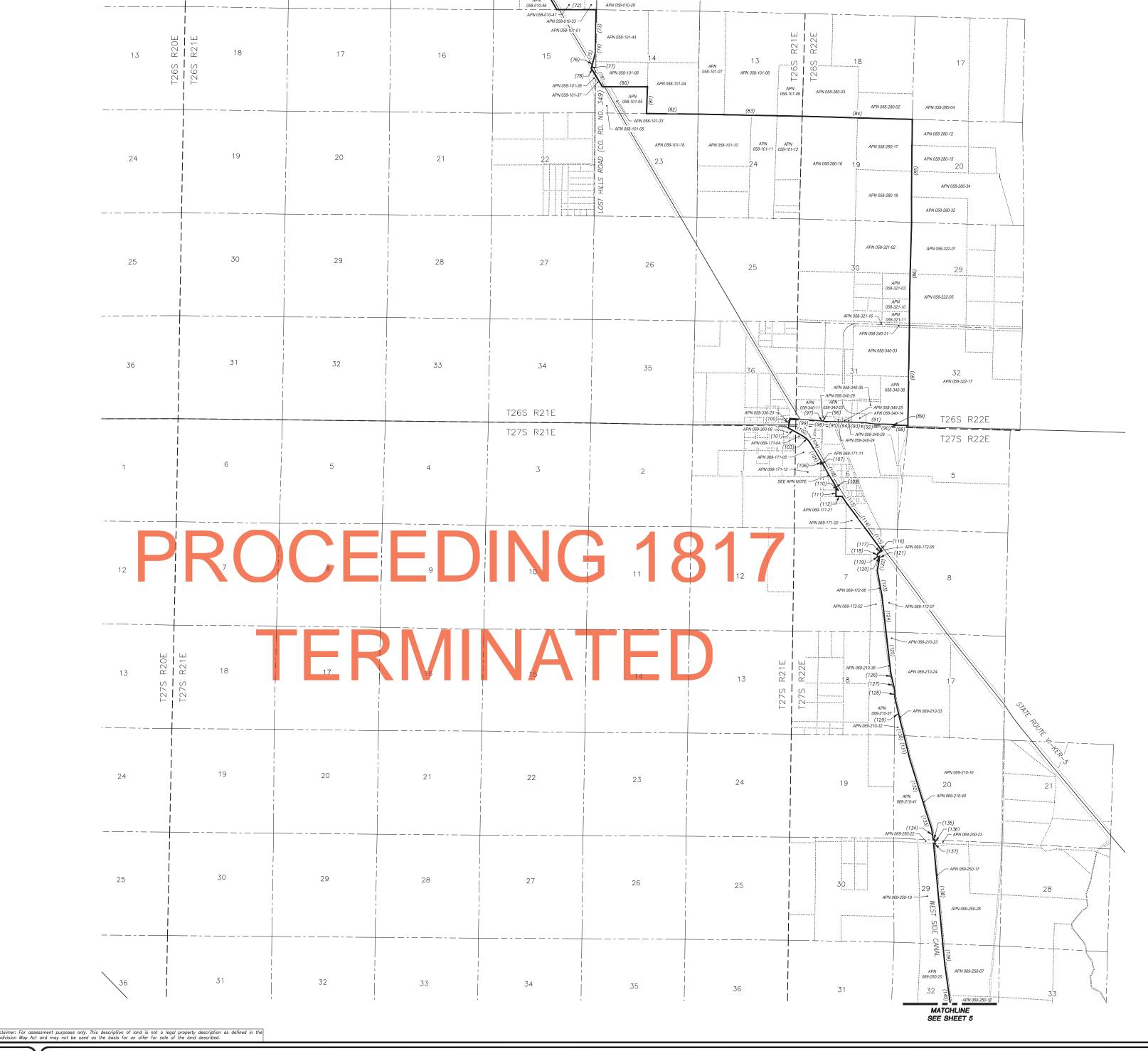












MATCHLINE SEE SHEET 3

LINE COURSE TABLE			
LINE #	BEARING	DISTANCE	
(72)	S89*59'55"E	1959.17	
(73)	S00°53'44"W	1902.61	
(74)	S00°53'44"W	186.51	
(75)	S13*46'50"W	568.41	
(76)	S16*01'58"W	304.14	
(77)	S17*25'49"E	125.58'	
(78)	S75*18'00"E	39.56'	
(79)	S30*18'00"E	1053.20'	
(80)	S89*16'59"E	2255.47'	
(81)	S00*55'44"W	1320.64	
(82)	S89*20'29"E	2637.65'	
(83)	S88*49'17"E	5342.58'	
(84)	S88*22'38"E	5649.38'	
(85)	S00°25'47"W	5280.13	
(86)	S01°12'19"W	5281.14	
(87)	S00°53'09"W	5146.82	
(88)	N88*26'01"W	732.77	
(89)	N01°36'09"E	37.26'	
(90)	N87*55'48"W	772.62'	
(91)	N86*57'26"W	275.23'	
(92)	N83°33'50"W	452.55'	
(93)	N87*36'47"W	901.01'	
(94)	N88*59'21"W	225.01'	
(95)	N88*36'18"W	924.62'	
(96)	N76*33'05"W	149.52	
(97)	S00*59'11"W	14.13'	
(98)	N83*33'34"W	195.40'	
(99)	(99) N84*36'16"W		
(100)	S10°16'37"W	515.39'	
(101)	S62*12'24"E	497.87	
(102)	S60°20'43"E	397.14	
(104)	S30°50'54"E	399.70'	
(105)	S30°18'00"E	738.07	
(106)	S00*54'27"W	147.86'	
(107)	(107) S89*18'10"E		
(108)	S30*18'00"E	1235.14	
(110)	N89*17'23"W	98.70'	
(111)	S00*52'51"W	330.08'	
(112)	S89*16'44"E	314.52	
(114)	S37*08'00"E	1534.61	

LINE #	BEARING	DISTANCE
(115)	S36*43'27"E	700.02
(116)	S37*08'00"E	299.99'
(117)	S52*52'00"W	265.00'
(118)	S05*06'51"W	152.53
(119)	S81*22'00"E	60.00'
(120)	N43*07'38"E	96.68'
(121)	S02*02'00"W	39.52
(122)	S06*16'00"W	699.40'
(123)	S10*16'00"E	1541.80'
(124)	S06*37'00"E	1645.30'
(125)	S07*13'01"E	1902.47
(126)	S09*55'01"E	434.76'
(127)	S14*15'01"E	564.47'
(128)	S00°01'00"E	305.03'
(129)	S14*15'01"E	1857.49
(130)	S07*54'01"E	346.93'
(131)	S14*44'07"E	1186.60'
(132)	S18*08'13"E	2780.89
(133)	S19*17'07"E	947.74
(134)	S09*10'34"E	594.29
(135)	S87*41'30"E	76.53'
(136)	S05*58'00"E	151.58'
(137)	N87*41'30"W	75.79'
(138)	S05*58'00"E	5190.54
(139)	S05*58'00"E	1075.47
(140)	S08*49'00"E	4242.43'

CURVE COURSE TABLE			
CURVE #	LENGTH	RADIUS	DELTA
(103)	423.56'	944.00'	25*42'29
(109)	307.17'	14130.00'	1*14'44"
(113)	984.14'	14130.00'	3*59'26"

CHECKED BY
KERN COUNTY SURVEYOR'S OFFICE
2023-08-16

Approved by:



NOTE

SEE INDIVIDUAL SHEETS FOR FOLLOWING INFORMATION: COURSE NUMBERS, LINE TABLES, CURVE TABLES, RADIAL TABLES AND ASSESSOR PARCEL NUMBERS.

ALL BEARINGS & DISTANCES COMPILED FROM RECORD.

LEGEND

PROPOSED LOST HILLS CONSOLIDATED SERVICE DISTRICT FORMATION (269,773+/- ACRES)

— — — SECTION

— — — TOWNSHIP/RANGE

— — MATCHLINE

APN NOTE

APNS WESTERLY OF THE PROPOSED CSD BOUNDARY IN SECTION 6, T. 27 S., R. 22 E., M.D.M ARE AS FOLLOWS FROM NORTH TO SOUTH: 069-180-01, 069-180-02, 069-180-13, 069-180-14, 069-180-17, 069-180-58 AND 069-180-61



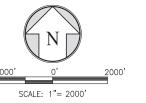
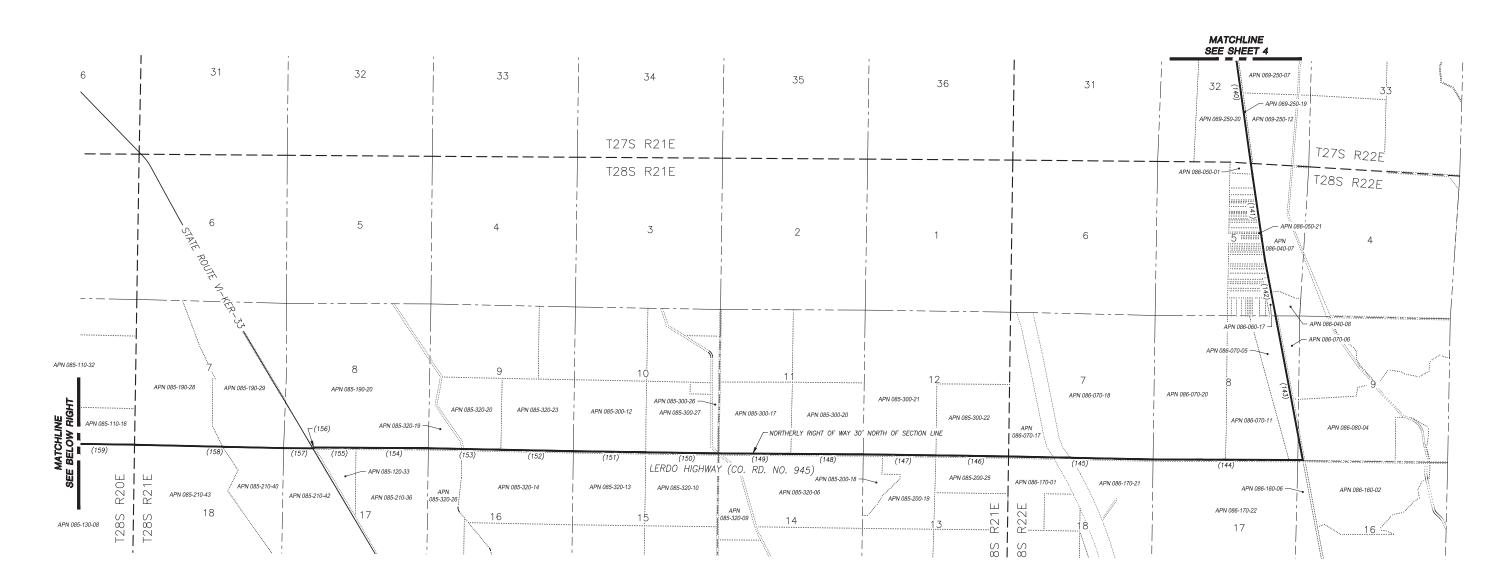


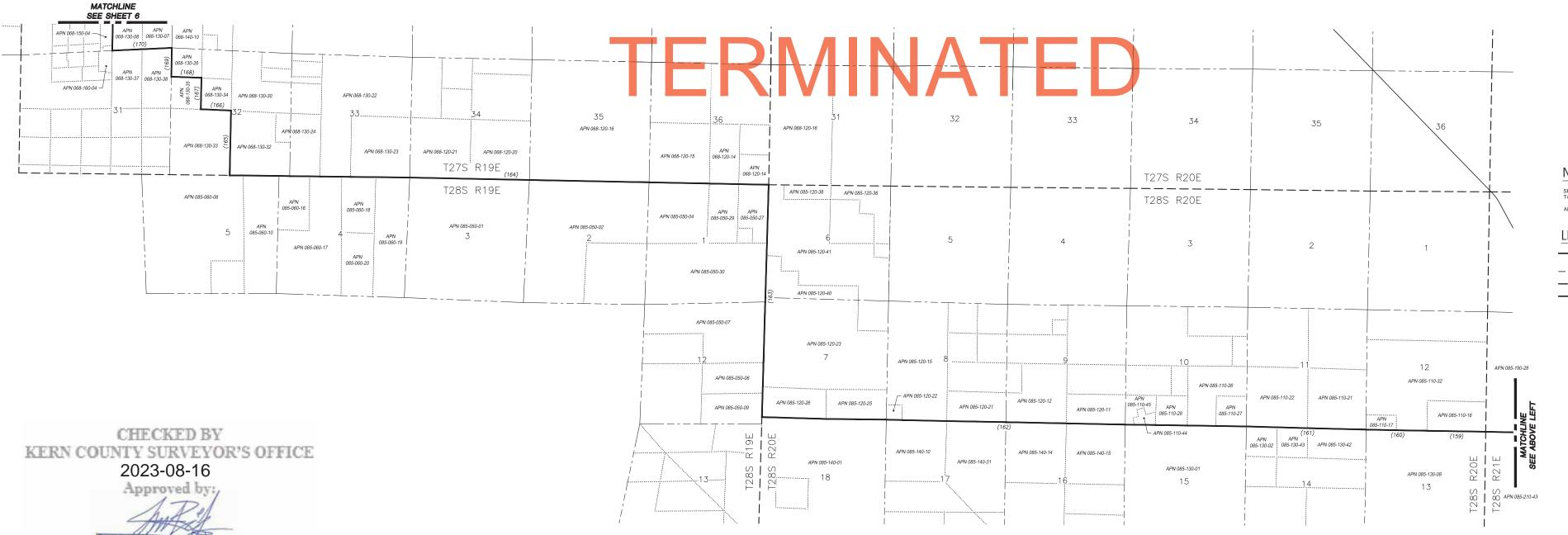
EXHIBIT "B"





LINE COURSE TABLE		
LINE #	BEARING	DISTANCE
(140)	S08*49'00"E	4242.43'
(141)	S08*47'10"E	3499.74
(142)	S11*38'10"E	2127.24
(143)	S11°38'00"E	5339.64
(144)	N89°48'09"W	5193.22
(145)	N88*49'11"W	5268.76
(146)	N89*10'47"W	2648.72
(147)	N89*10'38"W	2649.22
(148)	N89*37'24"W	2641.69
(149)	N89*37'06"W	2641.30
(150)	N89*08'23"W	2644.06
(151)	N89*08'29"W	2643.91
(152)	N88*49'17"W	2642.95
(153)	N88*49'13"W	2643.20'
(154)	N89*38'50"W	2638.34
(155)	N89°41'01"W	1604.28
(156)	S60°19'17"W	60.01
(157)	N89°41'01"W	982.10
(158)	N88°40'33"W	5435.58
(159)	N88*58'41"W	2644.99
(160)	N89*00'55"W	2647.91
(161)	N88*28'33"W	5279.87
(162)	N90°00'00"W	21343.74
(163)	N00'00'00"E	10560.00'
(164)	N90*00'00"W	23760.00
(165)	N00*00'00"E	2640.00'
(166)	N90*00'00"W	1320.00'
(167)	N00*00'00"E	1320.00'
(168)	N90°00'00"W	1320.00'
(169)	N00*00'00"E	1320.00'
(170)	N90°00'00"W	2640.00'

PROCEEDING 1817



NOTE

SEE INDIVIDUAL SHEETS FOR FOLLOWING INFORMATION: COURSE NUMBERS, LI TABLES, CURVE TABLES, RADIAL TABLES AND ASSESSOR PARCEL NUMBERS. ALL BEARINGS & DISTANCES COMPILED FROM RECORD.

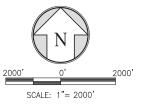
EGEND

PROPOSED LOST HILLS CONSOLIDATED SER
DISTRICT FORMATION (269,773+/ ACRES)

SECTION

SECTION
TOWNSHIP/RANGE
MATCHLINE

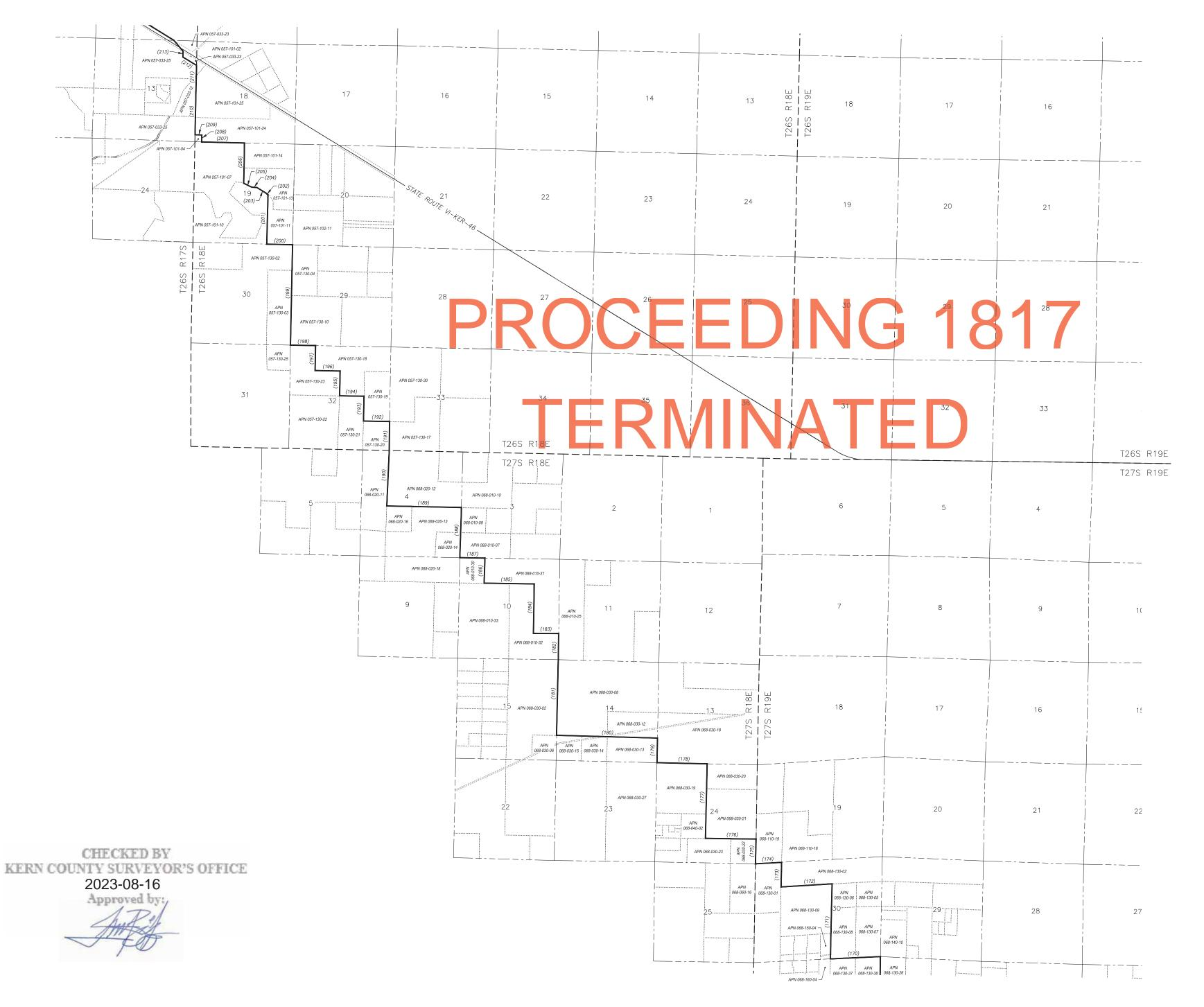




sclaimer: For assessment purposes only. This description of land is not a legal property description as defined in the bdiivision Map Act and may not be used as the basis for an offer for sale of the land described.







LINE COURSE TABLE LINE # BEARING DISTANCE (170) N90°00'00"W 2640.00 (171) N00*00'00"E 3960.00 (172) N90°00'00"W 2640.00 (173) N00*00'00"E 1320.00 (174) N90°00'00"W 1320.00 (175) N00°00'00"E 1320.00" (176) N90°00'00"W 2640.00 (177) N00°00'00"E 3960.00 (178) N90°00'00"W 2640.00" (179) N00°00'00"E 1320.00 (180) N90°00'00"W 5280.00 (181) N00°00'00"E 3960.00 (182) N00*00'00"E 1320.00 (183) N90°00'00"W 1320.00' (184) N00°00'00"E 2640.00' (185) N90°00'00"W 2640.00' (186) N00°00'00"E 1320.00 (187) N90°00'00"W 1320.00 (188) N00*00'00"E 2640.00 (189) N90°00'00"W 3960.00 (190) N00°00'00"E 2640.00' (191) N00°00'00"E 1320.00' (192) N90°00'00"W 1320.00" (193) N00°00'00"E 1320.00' (194) N90°00'00"W 1320.00 (195) N00°00'00"E 1320.00' (196) N90°00'00"W 1320.00 (197) N00*00'00"E 1320.00 (198) N90°00'00"W 1320.00 (199) N00°00'00"E 5280.00' (200) N88*30'51"W 1327.17 (201) N00*33'15"E 2644.33 (202) N43*50'36"W 284.10' (203) N68*59'10"W 388.73' (204) N87*25'24"W 228.51' (205) N66*51'04"W 550.35' (206) N01*19'38"E 2103.97' (207) N88*33'37"W 2287.79' (208) N01*10'02"E 331.24' (209) N88*31'03"W 320.92' (210) N01*11'18"E 2319.73' (211) N01°12'13"E 1376.04' (212) N58*25'17"W 822.02' (213) N01*21'40"E 323.17'

NOTE

SEE INDIVIDUAL SHEETS FOR FOLLOWING INFORMATION: COURSE NUMBERS, LINE TABLES, CURVE TABLES, RADIAL TABLES AND ASSESSOR PARCEL NUMBERS.

ALL BEARINGS & DISTANCES COMPILED FROM RECORD.

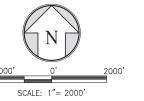
LEGEND

PROPOSED LOST HILLS CONSOLIDATED SER
DISTRICT FORMATION (269,773+/- ACRES)

— — — SECTION
— — — TOWNSHIP/RANGI

TOWNSHIP/R





sclaimer: For assessment purposes only. This description of land is not a legal property description as defined in the ubdivision Map Act and may not be used as the basis for an offer for sale of the land described.



